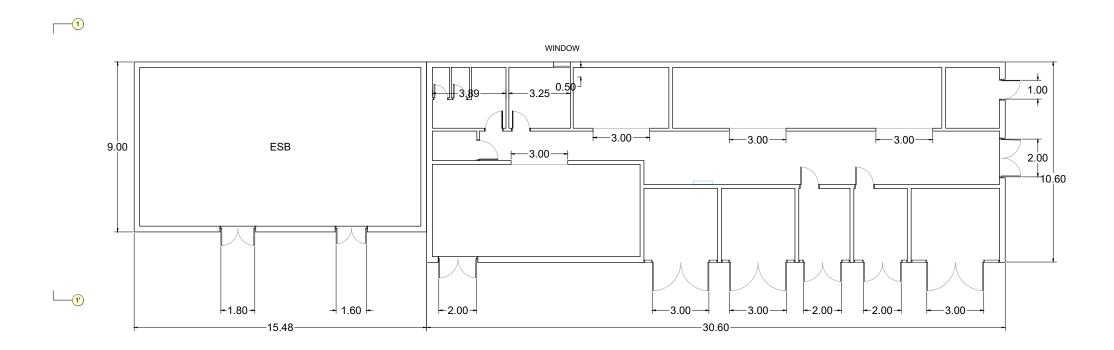
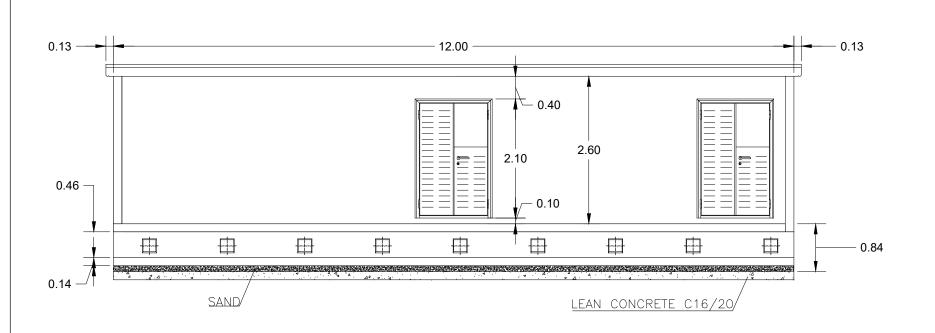


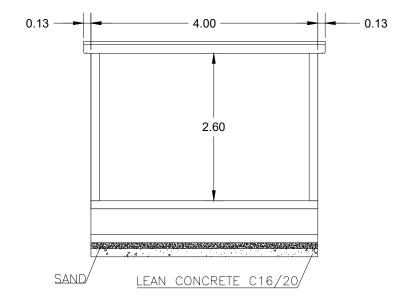
FRONT VIEW VIEW 1-1'



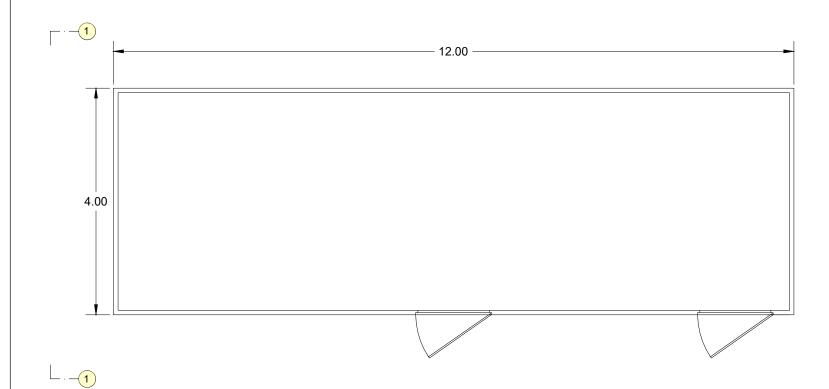
PLAN VIEW

	PLANNING ISSUE DESCRIPTION						Project DART	Drawing Title	SET TECHNICAL BUILDINGS M3 PARKWAY BUILDINGS DETAIL		
copied or otherwise repri Ordnance Survey Ireland Survey No. 0039720 (OSI Ac All elevations are in metr	NEV. DATE DESCRIPTION On this Rill (2002). This drawing is confidential and the copyright in it is owned by Irish Rail. This drawing must not be either loaned, copied or otherwise reproduced in whose or in part or used for any purpose without the prior permission of Irish Rail. Ondance Survey Ireland and Government of Ireland, All D.S. data used for plans are printed under "Copyright Ordance Survey reland" Survey No. 039720 (Dis Arest Date). All elevations are in metres and relate to DSI Geord Model (DSCM02) Main Head as defined by existing Project Control. All Co-ordinates are in this Traversers Mercade for (If IVs) as defined by OSI active OSI Sation Tallaght (College (TLLS)).				Consultant	IDOM	© 3	LROD ROUGHAN & O'DDNOVAN	West	Scale: 1/200@ A3 0 1.25 2.5	Drawing Number Project Originator Discipline Location Type Role Number Phase





VIEW 1'-1'



Client

SEB BUILDING

V01 April 2022 PLANNING ISSUE MCG MPT CCS

REV. DATE DESCRIPTION PRODUCED BY REVIEWED BY APPROVED BY

© Irish Rail (2020). This drawing is confidential and the copyright in it is owned by Irish Rail. This drawing must not be either loaned, copied or otherwise reproduced in whole or in part or used for any purpose without the prior parmission of Irish Rail.

© Ordinance Survey Irishand and Government of Irishand. All D.S. data used for pissa are printed under Copyright Ordinance Survey Ireland*

Survey No. 0099720 (03) Areid Data or 03 Lider Data) & Survey No. 2020/05, IMMA_180 (03) Vector Data).

All Co-ordinates are in metrics and relate to SIG Good Model (05/MOXO) Julial Thesis as defined by existing Project Control.

All Co-ordinates are in thish Transverse Mercator Grid (ITM) as defined by OSI active GPS station Tallaget College (TLLG).

FRONT VIEW

PLANT VIEW

Tionscadal Éireann Project Ireland 2040

IDOM

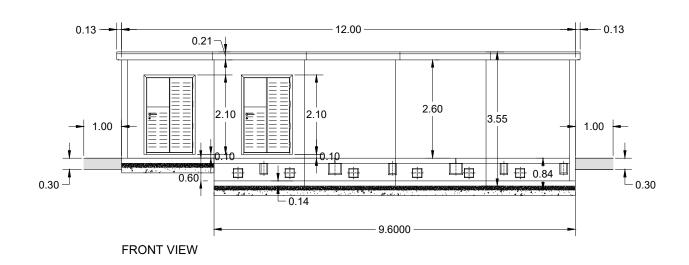


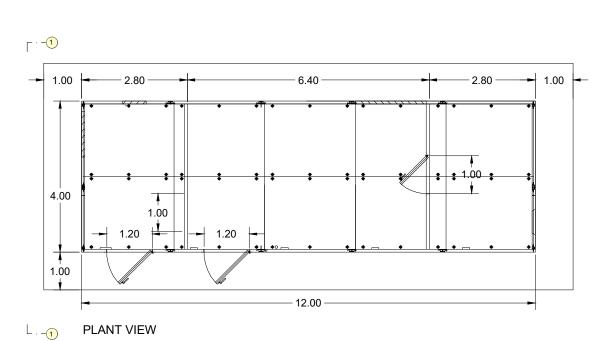


LROD

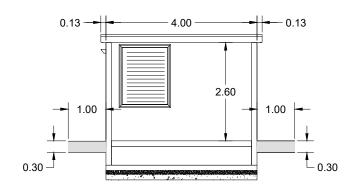


Drawing Title	SET TECHNICAL BUILDINGS						
	M3 PARKWAY BUILDINGS DETAIL						
	IVIO	1 / 11 (11 (17 (17 (17 (17 (17 (17 (17 (17	DOILDII 100 I	JE 17 (IE			
Scale:	Drawing Numbe	r Project O	riginator Discipline	Location Type	Role Numl	per Phase	
1:15@ A3		MAY I	MDC SET	RS17 DR	Z 001	0 D	
	Date:	Job No:	Status:		Rev:		
0 0.1875 0.375 0.750	April 2022	P/101086	F1-Approved	d & accepted	V01	Sheet: 02 of 04	






PSP BUILDING



VIEW 1'-1'



Tionscadal Éireann Project Ireland 2040

IDOM

Consultant

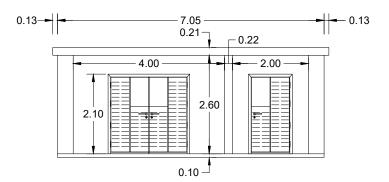




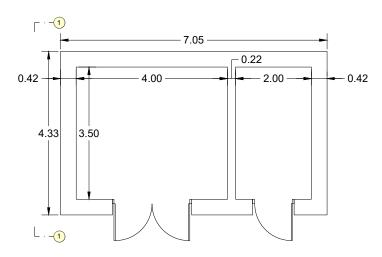
LROD



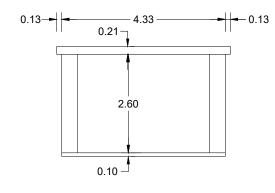
Drawing Title SET TECHNICAL BUILDINGS M3 PARKWAY BUILDINGS DETAIL								
Scale: 1:100 @ A3	Drawing Number			RS17 DR				
0 0.5 1.25 2.5 5	Date: April 2022	Job No: P/101086	Status: F1-Approve	ed & accepted	Rev: V01	Sheet: 01 of 01		



FRONT VIEW



PLANT VIEW



VIEW 1'-1'

10KV MV & SWITCH ROOM BUILDING

						CI
V01	April 2022	PLANNING ISSUE	MCG	MPT	CCS	
REV.	DATE	DESCRIPTION	PRODUCED BY	REVIEWED BY	APPROVED BY	

NEV. DATE | DESCRIPTION

(9 Inish Rall (2020). This drawing is confidential and the copyright in it is owned by frish Rall. This drawing must not be either foamed, copied or otherwise reproduced in whole or in part or used for any purpose without the prior partnission of Irish Rall.

(9 Ordnance Stury Irished and Government of Irishand, 10.5. data used or plans are printed under "Copyright Ordnance Survey Ireland"

Survey No. 0939726 (OSI Areia Date or OSI Lider Data). 8 Survey No. 20200S, INAL, 180 (OSI Vector Data).

All elevations are in meres and retails to DSI Good folder (IOSMOZ). Sulfied Head as defined by existing Project Control.

All Co-ordinates are in Irish Transverse Mercator Grid (ITM) as defined by OSI active GPS station Tallaght Callage (TLLG).



IDOM

Consultant





LROD



Drawing Title	
---------------	--

SET TECHNICAL BUILDINGS M3 PARKWAY BUILDINGS DETAIL

cale:	Drawing Numbe	r Project	Originator	Discipline	Location	Type I	Role	Numb	ber	Phase
:100 @ A3		MAY	MDC	SET	RS17	DR	Z	001	0	D
0 0.5 1.25 2.5 5	Date: April 2022	Job No: P/101086	Status:	1-Approved	i & accepte	:d	Rev: V0	1	Sheet	t: 04 of 04